The City of Winnipeg Diagrams Page 1 of 3

Appendix D - Diagrams and Illustrations

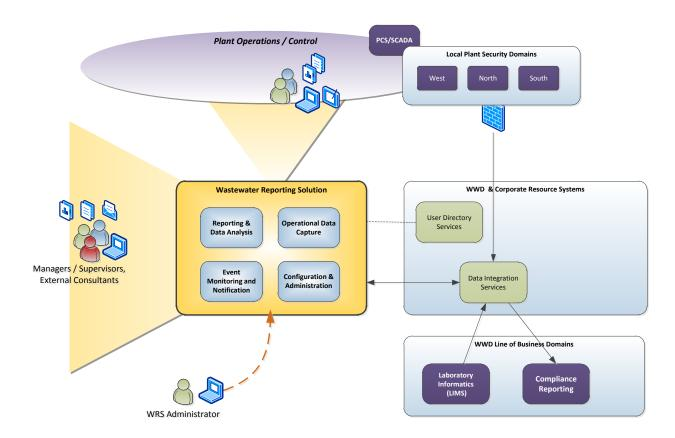


Figure 1 - WRS Conceptual Architecture

The City of Winnipeg Page 2 of 3

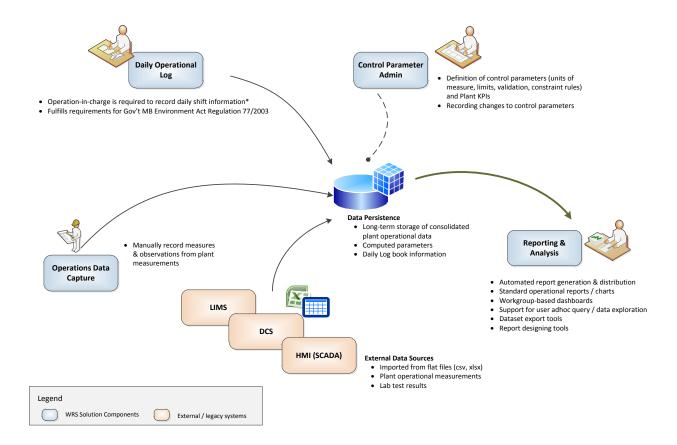


Figure 2 - WRS Functional Areas

The City of Winnipeg Page 3 of 3

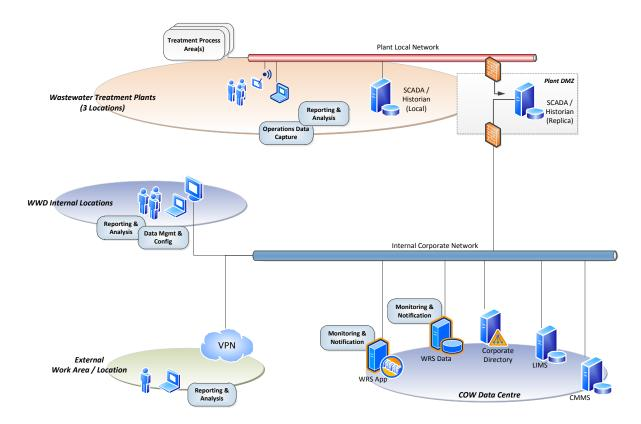


Figure 3 – WRS Network Model – Conceptual View

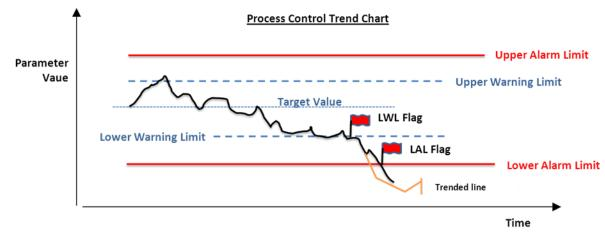


Figure 4 - Typical Process Control Trend Chart